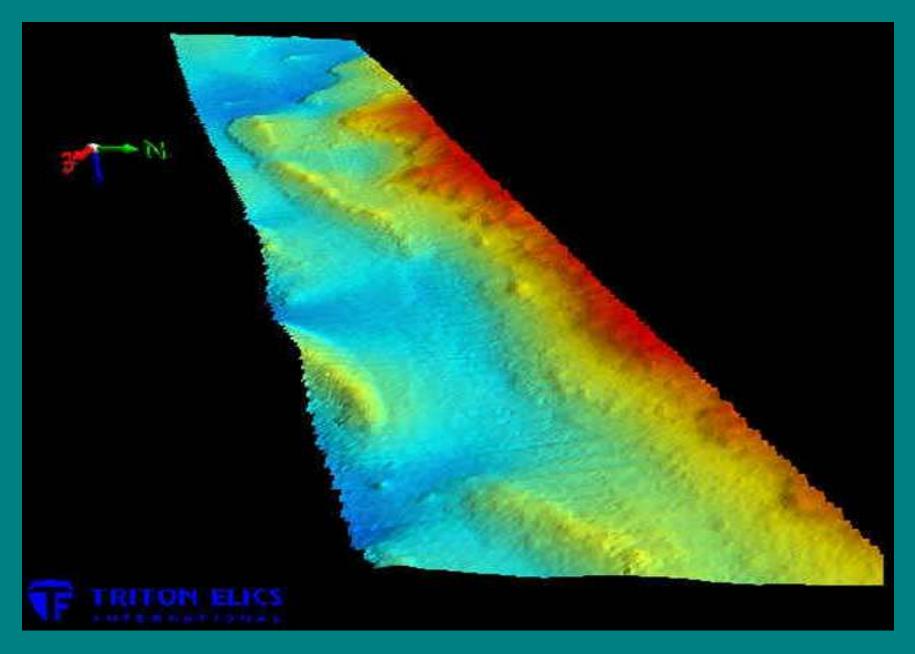
Perception

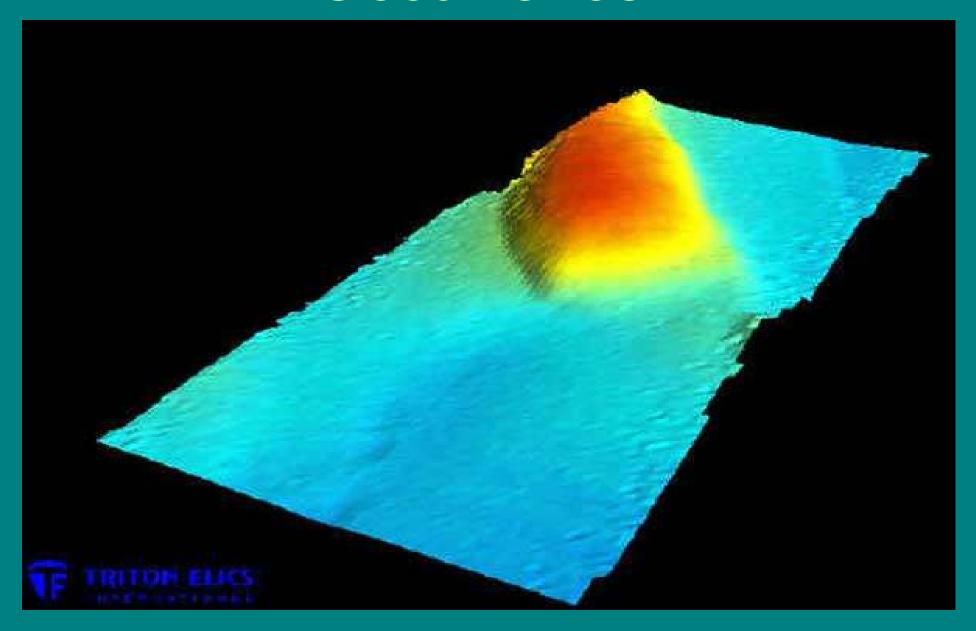
Perception

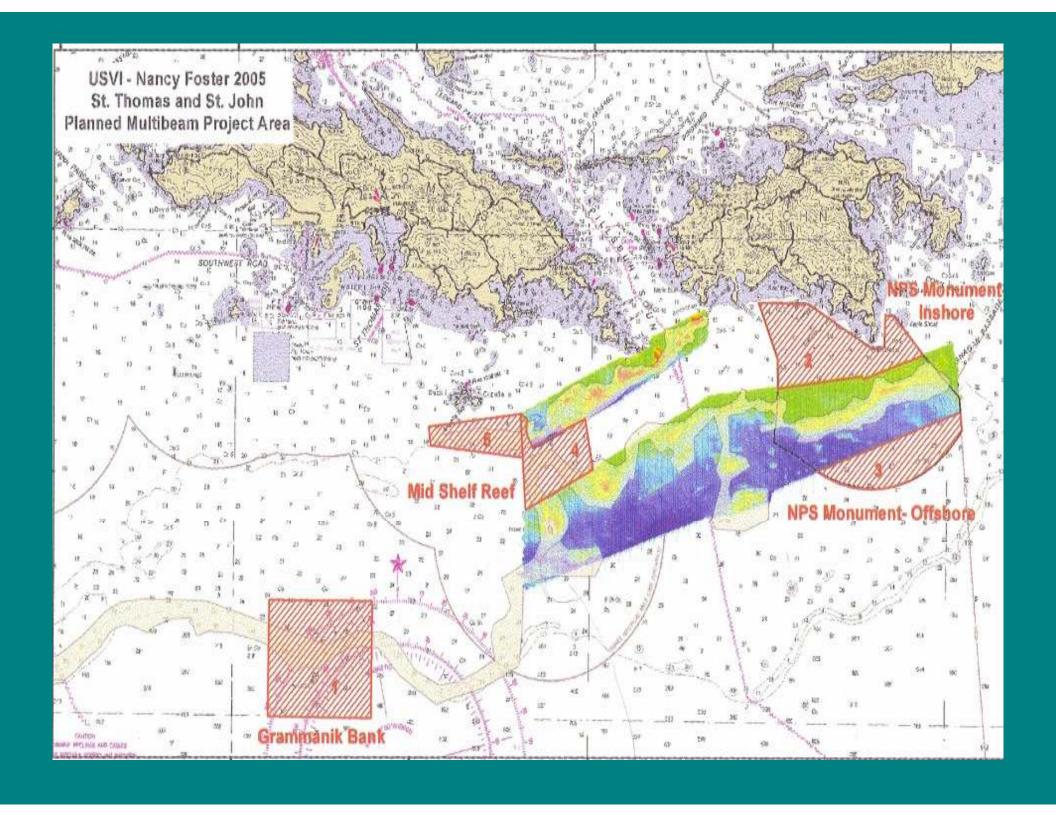
- Introduction
- GIS / Perception
- RISK
- Change
- Risk Perception/Decision Making
- Conclusion

Occurrence

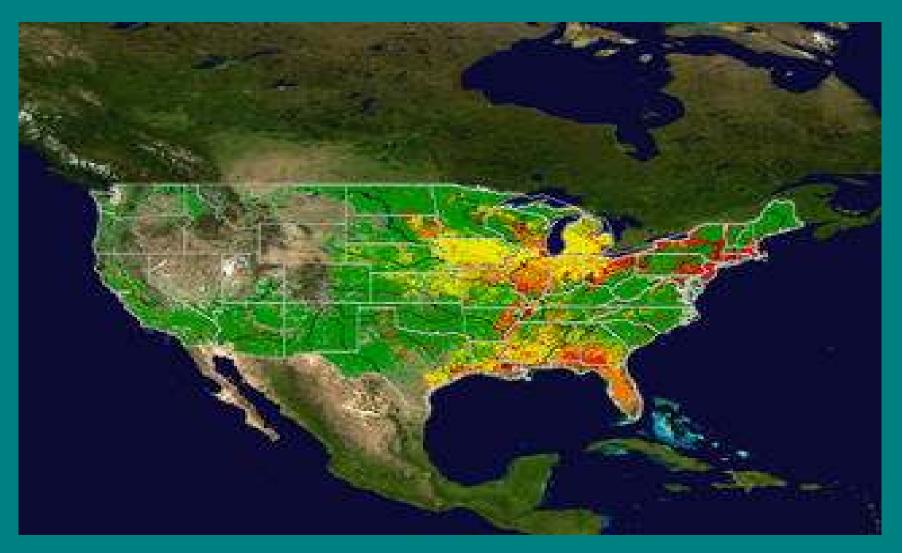


Occurrence



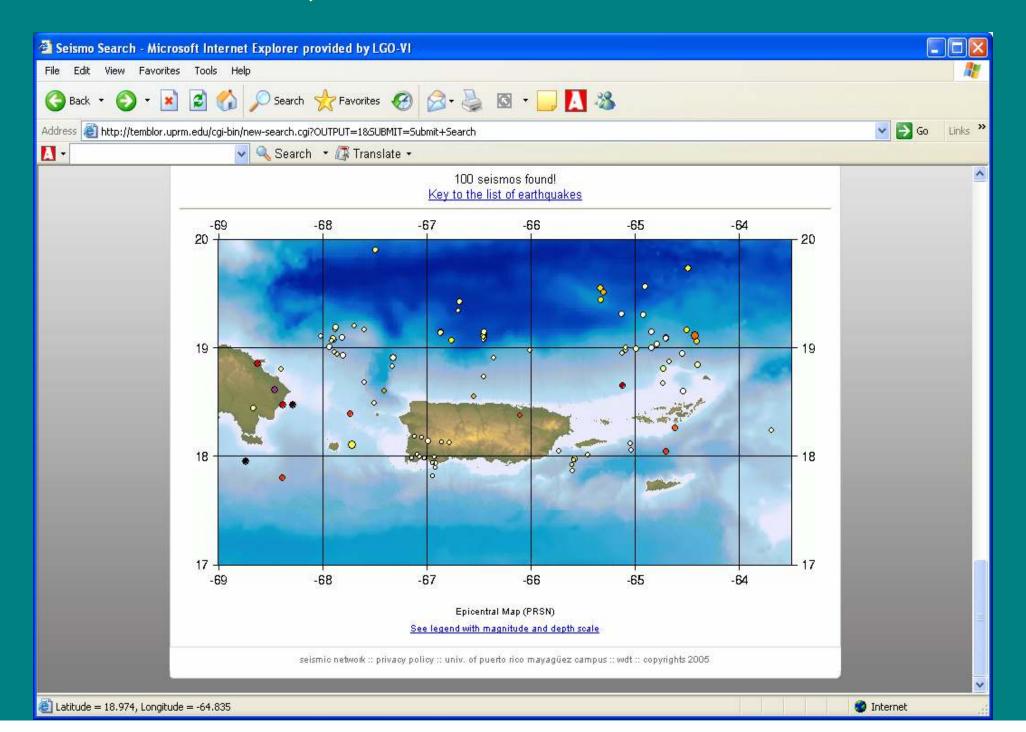


Sample West Nile Virus Rick Map

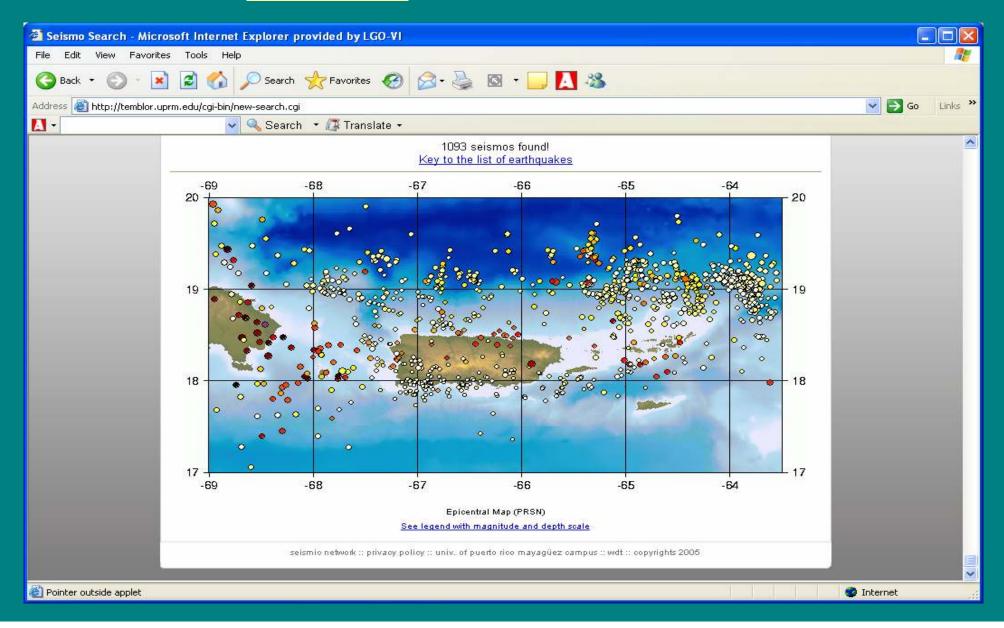


A sample West Nile Virus risk map for North America. http://svs.gsfc.nasa.gov/vis/a000000/a002500/a002570/index.html

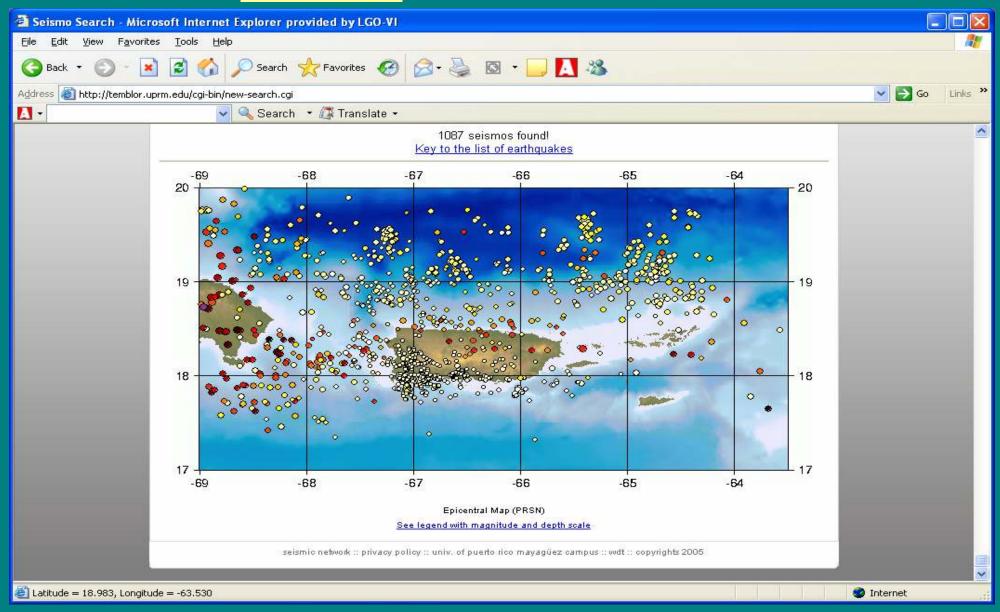
June 1-19, 2006 100 Seismic Events



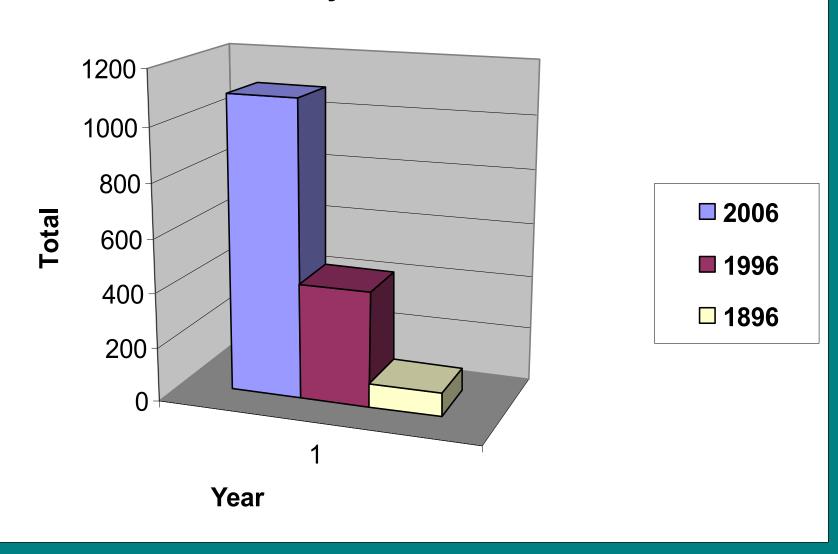
January 1 to June 19, 2006 1093 Seismic Events



January 1 to December 19, 2005 1087 Seismic Events



PR Seismic Network Search of Six Months January to June



In recent years, an additional research direction has emerged. With his expertise in architecture, building materials and natural hazards, Paradise has been asked increasingly by foreign agencies to assist in the evaluation of seismic risk (and tsunami and volcanic-related quake activity) and regional and/or community policies. However, as this work has developed, it has become clear that cultural differences and perceptions in risk assessment are dramatically influential. As a result, the team at the University of Arkansas' Geosciences Department has started to investigate these similarities and differences by interviewing scores of individuals in these at-risk communities – 300 people were interviewed in Agadir, Morocco in 2003, 400 were interviewed in Messina on Sicily in 2005 – all in the hopes of establishing a huge network of similar interviews as to why some communities plan for imminent disaster and others do not.

Tom Paradise

http://geosciences.uark.edu/138.htm

Questions

- What happened March 2006 Globally?
 361 seismic regional events
- What happened June 2005 Globally?
 111 seismic regional events
- What happened January 2004 Globally?
 139 seismic regional events

Virgin Islands Basins

